

NOTICE TO CONGRESS: MONTHLY UPDATE ON FLOOD MAPPING

Biggert-Waters Flood Insurance Reform Act of 2012 and Homeowner Flood Insurance Affordability Act of 2014

January 2022



TABLE OF CONTENTS

| 1. | Introduction | 1 |
|------|---|----|
| 2. | Risk MAP News | 2 |
| 3. | Notification | 3 |
| 3.1. | Estimated Release of Preliminary Maps | 3 |
| 3.2. | Estimated Release of Revised Preliminary Maps | 5 |
| 3.3. | Actions Taken by FEMA | 5 |
| 4. | LEGAL REQUIREMENTS | 10 |
| Арр | endix A: Risk MAP process graphic | 11 |
| App | endix B: Resources | 13 |

1. INTRODUCTION

Flooding is a serious risk to life and property in the United States, but flood risk changes over time. The FEMA Risk Mapping, Assessment, and Planning (Risk MAP) program helps communities understand and prepare for changing flood risks by updating flood maps. These updated flood maps help communities make decisions about building codes and other standards that make residents, homes and businesses safer from flooding.

By law, FEMA must look at community flood maps every 5 years and decide whether to update or change them. FEMA must also tell Congress every month about any planned changes to community flood maps. This Notice to Congress includes information about:

- Communities that (in the next 3 months) are scheduled to receive updated draft maps from FEMA (called preliminary maps and revised preliminary maps).
- Communities that have received preliminary or revised preliminary maps from FEMA.
- The period of time during which community notices will be published about the release of the maps and the appeals period.
- Communities that have received Letters of Final Determination (LFDs) about their updated maps.
- Communities where revised flood maps are considered final (called effective maps).

This monthly Notice to Congress will also include updates on the Risk MAP program, news on how communities are protecting themselves against flood risks, and other topics.

Risk MAP Vision

"The vision for Risk MAP is to deliver quality data that increases public awareness and leads to action that reduces risk to life and property."



2. RISK MAP NEWS


FEMA Region 8 Partners with TEDxMileHigh to Take Kids on a Virtual Adventure

On Nov. 6, FEMA Region 8, *Resilience Action Partners* and TEDxMileHigh hosted a virtual experience for kids aged 6 to 10. The choose-your-own-adventure story taught participants how to prepare for a disaster. FEMA is committed to teaching new audiences about natural hazards in their communities and the importance of reducing disaster risk.

Titled "Escape the Disaster," the experience challenged Zoom attendees to save the city from gigantic, rampaging gummy bears. Along the way, participants solved numerous scenarios, learning valuable tips like how to make a Go Bag, the importance of a family meeting spot, and how to avoid floodwaters.

TEDxMileHigh is a nonprofit based in Denver, Colorado. It was created to teach and inspire citizenship in Colorado and beyond. In fact, a family in London attended this event! TEDxMileHigh hosts "virtual field" trips for TEDx members. They are a great way for FEMA Region 8 to share core principles, such as "Building a Culture of Preparedness."

While the Nov. 6 event was live, Region 8 plans to create a self-led, digital version for kids across the country.



Thwarting giant gummy bears helped teach kids the value of disaster preparation.

3. NOTIFICATION

The following table shows preliminary and revised preliminary flood mapping studies that are expected to be released in the current month and the next two months. An additional table shows the studies where FEMA took action by issuing preliminary or revised maps; starting an appeal period; releasing an LFD or effective maps. All tables show the FEMA region, state and county where the action will take or has taken place. The tables also provide details on the flood mapping study status and estimated or actual dates.

3.1. ESTIMATED RELEASE OF PRELIMINARY MAPS

Some communities within the counties listed below have been studied to measure their flood risk. This flood hazard is shown in the Preliminary Flood Insurance Rate Maps (FIRMs) and Flood Insurance Study (FIS) report. The table identifies the month that FEMA plans to deliver the preliminary FIRM and FIS report to the designated community officials.

The column called "Estimated Schedule of Community Meeting" shows which quarter of the calendar year a community meeting to discuss the FIS and preliminary FIRM might be scheduled. In some cases, several meetings are needed to cover all communities that were studied.

Finally, the column named "Estimated Public Notice and Starting Appeal Period" shows which quarter of the calendar year an appeal period starts in a study area. The appeals period starts after the second notice is placed in the local newspaper. In study areas that cover a number of communities, notices will have to be put in several local papers, which means each community in a study could have a different publication date.

| Region | State | County Name | Estimated Preliminary Issuance | Estimated Schedule of Community Meetings | Estimated Public Notice and Starting Appeal Period |
|--------|-------|---------------------|--------------------------------------|---|--|
| 1 | NH | Hillsborough County | March 2022 | Quarter 2, 2022 | Quarter 3, 2022 |
| 1 | NH | Merrimack County | March 2022 | Quarter 2, 2022 | Quarter 3, 2022 |
| 2 | NY | Monroe County | February 2022 | Quarter 1, 2022 | Quarter 3, 2022 |
| 3 | VA | Hanover County | March 2022 | Quarter 2, 2022 | Quarter 3, 2022 |
| 3 | VA | Richmond City | February 2022 | Quarter 2, 2022 | Quarter 3, 2022 |
| 4 | AL | Bullock County | February 2022 | Quarter 2, 2022 | Quarter 3, 2022 |
| 4 | AL | Elmore County | February 2022 | Quarter 2, 2022 | Quarter 3, 2022 |
| 4 | AL | Lee County | February 2022 | Quarter 2, 2022 | Quarter 3, 2022 |
| 4 | AL | Macon County | February 2022 | Quarter 2, 2022 | Quarter 3, 2022 |
| 4 | AL | Montgomery County | February 2022 | Quarter 2, 2022 | Quarter 3, 2022 |
| 4 | AL | Russell County | February 2022 | Quarter 2, 2022 | Quarter 3, 2022 |
| 4 | AL | Tallapoosa County | February 2022 | Quarter 2, 2022 | Quarter 3, 2022 |
| 5 | IN | Fountain County | March 2022 | Quarter 2, 2022 | Quarter 3, 2022 |
| 5 | IN | Grant County | March 2022 | Quarter 2, 2022 | Quarter 3, 2022 |
| 5 | MI | Menominee County | March 2022 | Quarter 2, 2022 | Quarter 3, 2022 |
| 5 | MN | Pipestone County | March 2022 | Quarter 2, 2022 | Quarter 3, 2022 |
| 5 | MN | Rock County | March 2022 | Quarter 2, 2022 | Quarter 3, 2022 |

| Region | State | County Name | Estimated Preliminary Issuance | Estimated Schedule of Community Meetings | Estimated Public Notice and Starting Appeal Period |
|--------|----------|-------------------------------------|--------------------------------------|---|--|
| 5 | MN | St. Louis County | March 2022 | Quarter 2, 2022 | Quarter 3, 2022 |
| 5 | ОН | Crawford County | March 2022 | Quarter 2, 2022 | Quarter 3, 2022 |
| 5 | OH | Delaware County | March 2022 | Quarter 2, 2022 | Quarter 3, 2022 |
| 5 | OH | Fairfield County | March 2022 | Quarter 2, 2022 | Quarter 3, 2022 |
| 5 | OH | Licking County | March 2022 | Quarter 2, 2022 | Quarter 3, 2022 |
| 5 | ОН | Madison County | March 2022 | Quarter 2, 2022 | Quarter 3, 2022 |
| 5 | ОН | Marion County | March 2022 | Quarter 2, 2022 | Quarter 3, 2022 |
| 5 | ОН | Morrow County | March 2022 | Quarter 2, 2022 | Quarter 3, 2022 |
| 5 | ОН | Preble County | February 2022 | Quarter 2, 2022 | Quarter 3, 2022 |
| 5 | ОН | Union County | March 2022 | Quarter 2, 2022 | Quarter 3, 2022 |
| 5 | WI | Fond du Lac County | March 2022 | Quarter 2, 2022 | Quarter 3, 2022 |
| 5 | WI | Kenosha County | March 2022 | Quarter 2, 2022 | Quarter 3, 2022 |
| 5 | WI | Kewaunee County | January 2022 | Quarter 1, 2022 | Quarter 2, 2022 |
| 5 | WI | Milwaukee County | March 2022 | Quarter 2, 2022 | Quarter 3, 2022 |
| 5 | WI | Shawano County | January 2022 | Quarter 1, 2022 | Quarter 2, 2022 |
| 6 | OK | Cleveland County | February 2022 | Quarter 1, 2022 | Quarter 4, 2022 |
| 6 | OK | Oklahoma County | February 2022 | Quarter 1, 2022 | Quarter 4, 2022 |
| 7 | IA | Linn County | March 2022 | Quarter 2, 2022 | Quarter 3, 2022 |
| | KS | Barber County | March 2022 | Quarter 2, 2022 | Quarter 3, 2022 |
| 7 | KS MO | Harper County | March 2022 March 2022 | Quarter 2, 2022 | Quarter 2, 2022 |
| 7 | MO | Dunklin County | March 2022 | Quarter 2, 2022 | Quarter 3, 2022 |
| 7 | MO | Jefferson County Mississippi County | February 2022 | Quarter 2, 2022 Quarter 1, 2022 | Quarter 3, 2022 Quarter 2, 2022 |
| 7 | MO | Perry County | March 2022 | Quarter 2, 2022 | Quarter 3, 2022 |
| 7 | MO | Phelps County | March 2022 | Quarter 2, 2022 | Quarter 3, 2022 |
| 7 | NE | Cass County | February 2022 | Quarter 2, 2022 | Quarter 2, 2022 |
| 7 | NE | Douglas County | February 2022 | Quarter 2, 2022 | Quarter 2, 2022 |
| 7 | NE | Sarpy County | February 2022 | Quarter 2, 2022 | Quarter 2, 2022 |
| 7 | NE | Wayne County | February 2022 | Quarter 2, 2022 | Quarter 2, 2022 |
| 8 | СО | Mineral County | February 2022 | Quarter 2, 2022 | Quarter 3, 2022 |
| 8 | СО | Ouray County | February 2022 | Quarter 2, 2022 | Quarter 3, 2022 |
| 8 | ND | Stark County | March 2022 | Quarter 3, 2022 | Quarter 4, 2022 |
| 8 | SD | Codington County | February 2022 | Quarter 2, 2022 | Quarter 3, 2022 |
| 8 | SD | Davison County | March 2022 | Quarter 3, 2022 | Quarter 4, 2022 |
| 8 | SD | Hanson County | March 2022 | Quarter 3, 2022 | Quarter 4, 2022 |
| 8 | SD | Kingsbury County | March 2022 | Quarter 3, 2022 | Quarter 4, 2022 |
| 9 | AZ | Pinal County | March 2022 | Quarter 2, 2022 | Quarter 3, 2022 |
| 9 | CA | Alpine County | March 2022 | Quarter 2, 2022 | Quarter 3, 2022 |
| 9 | CA | Riverside County | March 2022 | Quarter 2, 2022 | Quarter 3, 2022 |
| 9 | CA | Sacramento County | March 2022 | Quarter 2, 2022 | Quarter 3, 2022 |
| 9 | CA | San Bernardino County | March 2022 | Quarter 2, 2022 | Quarter 3, 2022 |
| 10 | WA | Klickitat County | February 2022 | Quarter 2, 2022 | Quarter 3, 2022 |

3.2. ESTIMATED RELEASE OF REVISED PRELIMINARY MAPS

In some cases, FEMA may decide to issue a revised preliminary map to address changes to preliminary flood hazard determinations, or to address changes to a non-technical issue. The table below shows the studies for which FEMA plans to release revised preliminary maps. The actual release dates are scheduled in coordination with the state and/or local governments.

The table below shows an estimate for the month the revised maps will be released. Community meetings, notices in local papers, and dates of appeal periods are not shown because these are often not needed for revised preliminary maps.

| Region | State | County Name | Estimated Revised Preliminary Issuance |
|--------|-------|-------------------|---|
| 1 | MA | Essex County | March 2022 |
| 1 | MA | Middlesex County | March 2022 |
| 1 | MA | Norfolk County | March 2022 |
| 1 | MA | Plymouth County | March 2022 |
| 1 | MA | Suffolk County | March 2022 |
| 1 | MA | Worcester County | March 2022 |
| 1 | ME | Cumberland County | February 2022 |
| 1 | ME | York County | February 2022 |
| 3 | MD | Frederick County | March 2022 |
| 3 | PA | Bradford County | March 2022 |
| 5 | IN | Lake County | February 2022 |
| 5 | MN | Wright County | March 2022 |
| 7 | IA | Louisa County | February 2022 |
| 7 | МО | Greene County | March 2022 |
| 8 | СО | Weld County | February 2022 |
| 8 | ND | Stark County | January 2022 |
| 9 | AZ | Yavapai County | March 2022 |
| 10 | OR | Lane County | January 2022 |

3.3. ACTIONS TAKEN BY FEMA

The table below shows the counties where FEMA released a preliminary FIRM and FIS report, began a 90-day appeal period, released a revised preliminary FIRM and FIS report, or sent LFDs in the previous month. It also identifies counties where FIRMs and FIS reports became effective during the previous month.

| Region | State | County Name | Action Taken | Date |
|--------|-------|-----------------|----------------|------------|
| 1 | NH | Grafton County | Preliminary | 12/13/2021 |
| 1 | NH | Sullivan County | Preliminary | 12/14/2021 |
| 2 | NJ | Monmouth County | LFD Issued | 12/15/2021 |
| 2 | NJ | Ocean County | Maps Effective | 12/16/2021 |

| Region | State | County Name | Action Taken | Date |
|--------|-------|--------------------------|---------------------|------------|
| 2 | NY | Cayuga County | Appeal Start | 12/15/2021 |
| 2 | NY | Oswego County | Appeal Start | 12/17/2021 |
| 3 | VA | Dinwiddie County | LFD Issued | 12/1/2021 |
| 3 | VA | King George County | Maps Effective | 12/2/2021 |
| 3 | VA | Northumberland County | Maps Effective | 12/30/2021 |
| 4 | FL | Miami-Dade County | Appeal Start | 12/1/2021 |
| 4 | GA | Hancock County | Appeal Start | 12/29/2021 |
| 4 | GA | Madison County | LFD Issued | 12/15/2021 |
| 4 | GA | Morgan County | Appeal Start | 12/30/2021 |
| 4 | GA | Oglethorpe County | LFD Issued | 12/15/2021 |
| 4 | GA | Putnam County | Appeal Start | 12/30/2021 |
| 4 | MS | Coahoma County | Maps Effective | 12/16/2021 |
| 4 | MS | Sharkey County | Preliminary | 12/8/2021 |
| 4 | MS | Washington County | Preliminary | 12/8/2021 |
| 4 | NC | Craven County | LFD Issued | 12/15/2021 |
| 4 | NC | Hyde County | LFD Issued | 12/15/2021 |
| 4 | NC | Jones County | LFD Issued | 12/15/2021 |
| 4 | NC | Tyrrell County | LFD Issued | 12/15/2021 |
| 4 | NC | Washington County | LFD Issued | 12/15/2021 |
| 4 | SC | Horry County | Maps Effective | 12/16/2021 |
| 5 | IL | Hardin County | Appeal Start | 12/23/2021 |
| 5 | IN | Allen County | Preliminary | 12/9/2021 |
| 5 | IN | Bartholomew County | Appeal Start | 12/23/2021 |
| 5 | IN | Hendricks County | LFD Issued | 12/15/2021 |
| 5 | MI | Alcona County | LFD Issued | 12/1/2021 |
| 5 | MI | Alpena County | LFD Issued | 12/1/2021 |
| 5 | MI | Arenac County | LFD Issued | 12/15/2021 |
| 5 | MI | Emmet County | LFD Issued | 12/1/2021 |
| 5 | MI | Iosco County | LFD Issued | 12/15/2021 |
| 5 | MI | Leelanau County | Appeal Start | 12/30/2021 |
| 5 | MN | Pennington County | Revised Preliminary | 12/17/2021 |
| 5 | ОН | Lucas County | Revised Preliminary | 12/3/2021 |
| 5 | WI | Door County | Preliminary | 12/17/2021 |
| 5 | WI | Ozaukee County | Preliminary | 12/30/2021 |
| 5 | WI | Racine County | Preliminary | 12/23/2021 |
| 6 | TX | Orange County | Maps Effective | 12/16/2021 |
| 7 | IA | Cherokee County | Maps Effective | 12/2/2021 |
| 7 | IA | Crawford County | Maps Effective | 12/2/2021 |
| 7 | IA | Humboldt County | LFD Issued | 12/1/2021 |
| 7 | IA | Ida County | LFD Issued | 12/1/2021 |
| 7 | IA | Monona County | LFD Issued | 12/15/2021 |

| Region | State | County Name | Action Taken | Date |
|--------|-------|-------------------|---------------------|------------|
| 7 | IA | Sac County | LFD Issued | 12/1/2021 |
| 7 | IA | Union County | LFD Issued | 12/1/2021 |
| 7 | KS | Brown County | LFD Issued | 12/1/2021 |
| 7 | KS | Douglas County | LFD Issued | 12/1/2021 |
| 7 | KS | Ellis County | LFD Issued | 12/15/2021 |
| 7 | KS | Lyon County | LFD Issued | 12/15/2021 |
| 7 | MO | Stone County | Appeal Start | 12/16/2021 |
| 7 | MO | Wright County | Preliminary | 12/4/2021 |
| 7 | NE | Cheyenne County | Preliminary | 12/17/2021 |
| 7 | NE | Deuel County | Preliminary | 12/17/2021 |
| 8 | CO | Adams County | Maps Effective | 12/2/2021 |
| 8 | СО | Douglas County | Maps Effective | 12/2/2021 |
| 8 | CO | Larimer County | Revised Preliminary | 12/20/2021 |
| 8 | СО | Rio Blanco County | Maps Effective | 12/2/2021 |
| 8 | MT | Silver Bow County | LFD Issued | 12/1/2021 |
| 8 | ND | Emmons County | Preliminary | 12/8/2021 |
| 8 | WY | Goshen County | LFD Issued | 12/1/2021 |
| 9 | CA | Shasta County | Maps Effective | 12/1/2021 |
| 9 | CA | Sierra County | Preliminary | 12/20/2021 |
| 9 | NV | Elko County | Appeal Start | 12/22/2021 |
| 10 | WA | Clallam County | Appeal Start | 12/30/2021 |
| 10 | WA | Clark County | Appeal Start | 12/22/2021 |

Information on "Preliminary and Revised Preliminary" Actions

For the flood risk studies shown above, FEMA gave copies of either the initial or the revised FIRM and FIS report to all communities involved. Copies are also online at https://msc.fema.gov/portal/search and https://msc.fema.gov/fmcv.

FEMA encourages local officials to widely share their copies with residents, business owners, elected officials and others in the community. This helps in adding to or correcting non-technical information such as layout and labeling of roads, bridges, and streams, and other features. Requests to change such information can be made during the community review period, at a community meeting, and during the 90-day appeal period. Approved changes will be shown on the final FIRM and in the final FIS report.

Information on "Appeal Start" Actions

Under the National Flood Insurance Act, there are limited rights to appeal findings in the preliminary FIRM and FIS reports. Appeals can be made by owners or renters of real property within a community who believe that their property rights are adversely affected, and/or by an affected community.



Important information on the process can be found in the document called "Guidance for Flood Risk Analysis and Mapping: Appeal and Comment Processing," which can be found at https://www.fema.gov/sites/default/files/2020-02/Appeal_Comment_Processing_Guidance_Feb_2019.pdf.

Information on "LFD Issued" Actions

A statutory 90-day appeal period was held, and FEMA resolved any appeals or comments received during that period. FEMA has sent the LFD to the chief executive officer of all affected communities, all individual appellants, and the state coordinating agency and will publish the final flood hazard information in the *Federal Register*. The updated FIRM panels will become effective 6 months from the date of the LFD. Final FIRM and FIS reports will officially be archived on the Flood Map Service Center (MSC) website at https://msc.fema.gov.

Property owners' flood insurance rates may be affected once a FIRM becomes effective. Resources are available to help homeowners understand the importance of flood insurance and the steps they can take to reduce their rates. For additional information about flood insurance, visit https://www.fema.gov/flood-insurance.

To view upcoming map changes, please visit the Flood Map Changes Viewer at https://msc.fema.gov/fmcv.

Information on "Maps Effective" Actions

The updated FIRM and FIS report issued by FEMA have become effective. Effective FIRMs are used by communities to administer floodplain management regulations and mitigate flood damage. Local citizens use them to determine the flood zone for their property or structure. Lending institutions use them to determine whether flood insurance is required. Insurance rates may be affected for property owners once a FIRM becomes effective. To view the effective FIRMs, please visit the Map Service Center at https://msc.fema.gov/portal/search.

Additional flood mapping information and resources can be found on the FEMA website at https://www.fema.gov/flood-maps. In addition, the FEMA Mapping and Insurance eXchange (FMIX) is available to answer questions by telephone, toll free, at 1-877-336-2627 (FEMA MAP) or by email at FEMA-FMIX@fema.dhs.gov. A list of additional resources for information can be found in Appendix B of this Notice to Congress. If you have any questions or concerns regarding the information in this document, please contact the appropriate FEMA Regional External Affairs staff listed below.

FEMA Regional External Affairs Contact List

| FEMA Region | Name | Telephone Number | Email Address |
|-------------|-----------------|------------------|---------------------------------|
| 1 | Dennis Pinkham | 617-956-7547 | Dennis.Pinkham@fema.dhs.gov |
| 2 | Kevin Sullivan | 202-480-1053 | Kevin.Sullivan@fema.dhs.gov |
| 3 | Nicholas Morici | 267-546-6419 | Nicholas.Morici@fema.dhs.gov |
| 4 | Hallie Anderson | 202-826-3190 | Hallie.Anderson@fema.dhs.gov |
| 5 | Dan Shulman | 312-408-4427 | Dan.Shulman@fema.dhs.gov |
| 6 | Juan Ayala | 940-898-5105 | Juan.Ayala@fema.dhs.gov |
| 7 | Luis Zenteno | 202-875-3473 | Luis.Zenteno@fema.dhs.gov |
| 8 | Megan Floyd | 303-235-4638 | Megan.Floyd@fema.dhs.gov |
| 9 | Frank Mansell | 510-627-7068 | Frank.Mansell@fema.dhs.gov |
| 10 | Jen Patterson | 202-706-1725 | Jennifer.Patterson@fema.dhs.gov |

4. LEGAL REQUIREMENTS

The Biggert-Waters Flood Insurance Reform Act of 2012 (Biggert-Waters), as amended by the Homeowner Flood Insurance Affordability Act of 2014, directs FEMA to notify Members of Congress when constituents in their districts will be affected by a flood mapping update. Public Law 112-141, div. F, title II, §100216, July 6, 2012, 126 Stat. 927; Pub. L. 113-89, §§27, 30, Mar. 21, 2014, 128 Stat. 1033, 1034; 42 U.S.C. §4101b (d) (1)(G)(i) and (H) (2014). Under Biggert-Waters:

- The Administrator shall, not less than 30 days before issuance of any preliminary map, notify the Senators for each State affected and each Member of the House of Representatives for each congressional district affected by the preliminary map in writing of the estimated schedule for:
 - Community meetings regarding the preliminary map
 - o Publication of notices regarding the preliminary map in local newspapers
 - The commencement of the appeals process regarding the map

See Biggert-Waters, as amended, at 42 U.S.C. §4101b (d)(1)(G)(i).1

Biggert-Waters also states:

• The Administrator shall, upon the issuance of any proposed map and any notice of an opportunity to make an appeal relating to the proposed map, notify the Senators for each State affected and each Member of the House of Representatives for each congressional district affected by the proposed map of any action taken by the Administrator, with respect to the proposed map or an appeal relating to the proposed map.

See Biggert-Waters, as amended, at 42 U.S.C. §4101b (d)(1)(H).

In accordance with these requirements, this document serves as notification to Congress and provides details on studies with an estimated issuance of preliminary or revised preliminary flood maps in the current month and the next 2 months, and studies for which preliminary or revised preliminary flood maps and/or LFDs were issued last month.² LFDs are the actions taken by FEMA to finalize the flood hazard data shown on a preliminary FIRM. This document also provides details on statutory administrative appeal periods³ that were initiated and maps that went effective last month.



¹ FEMA is working to develop the additional administrative process required to implement 42 U.S.C. §4101b (d)(1)(G)(ii) and will update this Notice as appropriate.

 $_{\rm 2}\,\text{For}$ definitions of flood map, LFD, and other terms, please refer to Appendix B.

³ For more details, see "Information on 'Appeal Start' Actions" in Section 4.3.

APPENDIX A: RISK MAP PROCESS GRAPHIC

The information graphic below shows the process for flood map creation and updates.

FEMA Risk MAP Process



DISCOVERY

FEMA gathers information about local flood hazards and their risk in close coordination with the community to prioritize future mapping, risk assessment, or mitigation planning assistance.



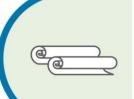








Determination to move forward with Risk MAP study.









ENGINEERING & MODELING

FEMA analyzes the information gathered during Discovery and develops the first draft of the maps, called "work maps".



FLOOD RISK REVIEW (if needed)

Community officials review and provide initial feedback on the work maps and engineering decisions. FEMA uses the feedback to modify the maps and develop the preliminary Flood Insurance Rate Map (FIRM). Using this information, officials begin to identify and advance mitigation action in their community.





PRELIMINARY MAP RELEASE

- Community Coordination and Outreach Meeting
 Community officials learn the implications of the updated map and the steps and timeline to adopt the updated map.
- Open House

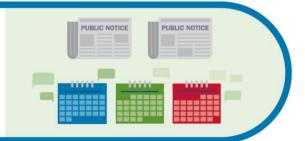
Citizens learn about their local flood risks, and what resources are available from the State, FEMA, and other partners to reduce risk.

Risk MAP Process Continued



90-DAY APPEAL AND COMMENT PERIOD

Following two public notices, community members can submit technical data to support a request to revise the FIRM though the 90-day appeals process. All appeals, including all supporting documentation, must be submitted through the appropriate community official.





ADOPTION & COMPLIANCE

Communities participating in the NFIP must adopt a compliant floodplain management ordinance by the map effective date to remain in good standing as an NFIP participant.



6 LETTER OF FINAL DETERMINATION

After all appeals are resolved, FEMA sends a Letter of Final Determination, kicking off a six-month period for communities to adopt the new flood maps.



RESILIENCE MEETING

FEMA, State and local officials, and partners work to identify and review resilience strategies, planning options, and potential actions to reduce risk.



EFFECTIVE MAPS

Once effective, new maps and products are available through FEMA's Flood Map Service Center. The new data will inform flood insurance decisions and local building regulations. Community members can submit data to amend or revise the FIRM as part of a Letter of Map Change (LOMC) process.







APPENDIX B: RESOURCES

The following additional resources provide a better understanding of key elements of this report.

Implementation of the Biggert-Waters Flood Insurance Reform Act of 2012 and the Homeowner Flood Insurance Affordability Act

| Website | http://www.fema.gov/flood-insurance/rules-legislation/laws |
|---------|--|
| | |

| National Flood Insurance Program | |
|----------------------------------|-------------------------------------|
| Website | http://www.fema.gov/flood-insurance |
| Phone | 888-379-9531 (toll free) |
| E-mail | floodsmart@fema.dhs.gov |

| Risk MAP Program | |
|------------------|---|
| Website | http://www.fema.gov/flood-maps/tools-resources/risk-map |
| Phone | 877-336-2627 (toll free) |
| E-mail | FEMA-FMIX@fema.dhs.gov |